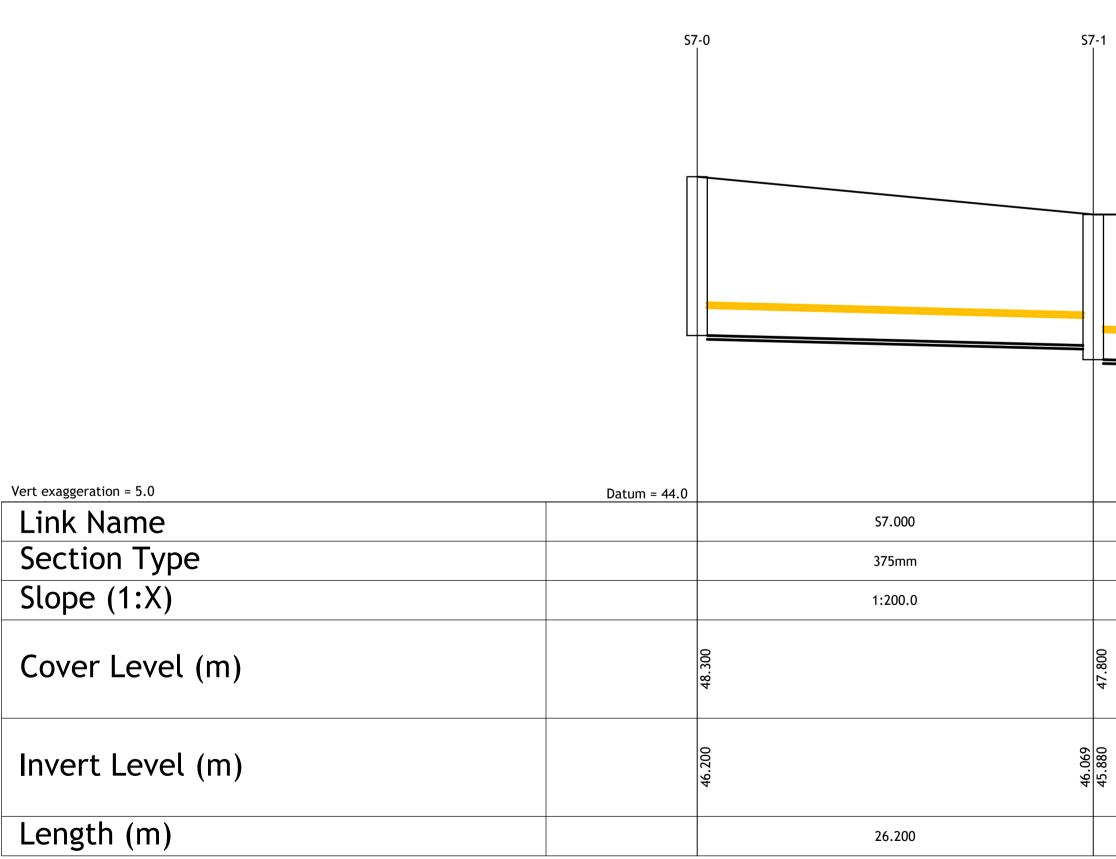


Vert exaggeration = 5.0	Datum = 44.0		
Link Name		S4.001	
Section Type		150mm	
Slope (1:X)		1:80.0	
Cover Level (m)		48.400	48.400
Invert Level (m)		47.500 47.429	
Length (m)		5.709	

SIC4-0 TO S1-6 LONG SECTION

SCALE 1:250, 5x VERTICAL EXAGGERATION



S7-0 TO S1-14 LONG SECTION

SCALE 1:250, 5x VERTICAL EXAGGERATION

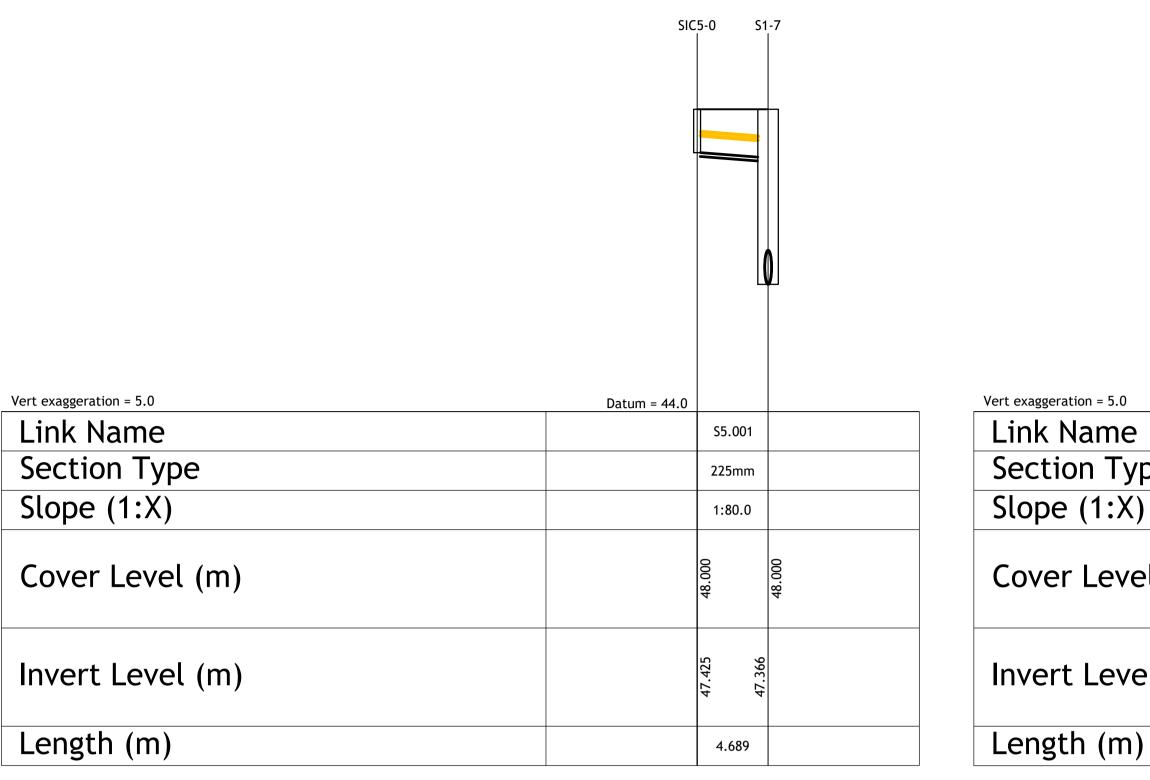


bmtrada

Rev	Amendment	Ву	Date	Rev	Amendment	Ву	Date	Client:
C01	STAGE 2 LRD SUBMISSION	DAP	2024-03-07					
C02	STAGE 3 LRD SUBMISSION	AF	2024-08-02					
C03	STAGE 3 LRD SUBMISSION	AF	2024-12-06					1 Celbridge West Land Limited
								Limited

Length (m)

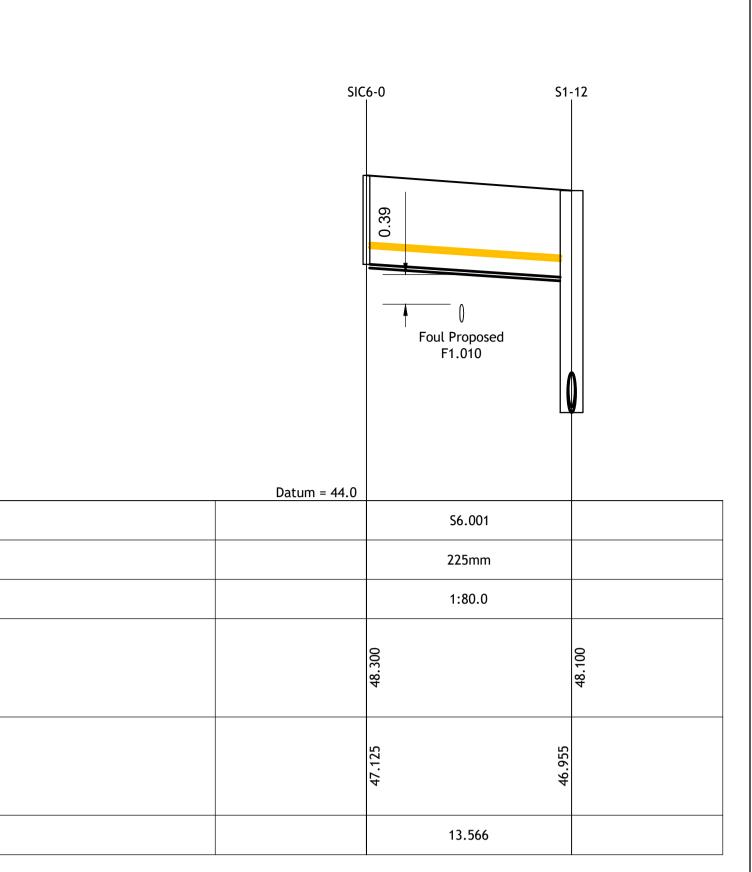
SCALE 1:250, 5x VERTICAL EXAGGERATION SCALE 1:250, 5x VERTICAL EXAGGERATION S7-2 S7-3 S7-4 S7-5 Foul Proposed F5.000 à o. S7.001 S7.003 S7.004 S7.002 375mm 375mm 375mm 375mm 1:200.0 1:300.0 1:300.0 1:200.0 45.537 45.250 45.742 45.742 45.649 45.649 45.583 45.583 27.644 19.935 18.617 13.759

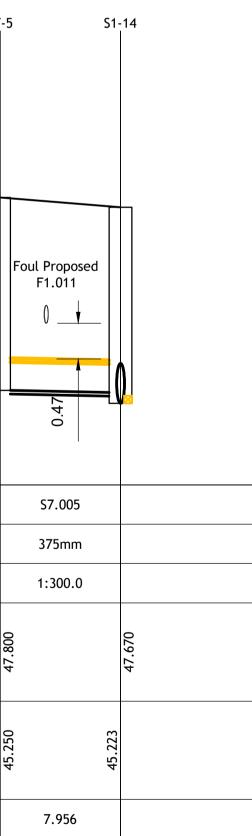


SIC5-0 TO S1-7 LONG SECTION

Vert exaggeration = 5.0
Link Name
Section Type
Slope (1:X)
Cover Level (m)
Invert Level (m)
Length (m)

SIC6-0 TO S1-12 LONG SECTION







Project:									
FORTFIELD ROAD, TERENURE, DUBLIN 6W									
Title: SURFACE WATER LONG SECTIONS - SHEET 3									
Drawn: A. FERREIRA	Date drawn: FEBRUARY 2024	Technician Check: PJ. MULCAHY	Engineer Check: MC. DALY	Approved: P. CASEY					
Project No: 222102	Model Ref: 222102-PUNCH-XX-	.0							
Scale @ A1: AS SHOWN	Document No: 222102-	Revision No: CO3							