# FORTFIELD ROAD, D6W

**VERIFIED VIEWS & VISUALIZATION** 

07.11.2024





# **CONTENTS**

VERIFIED VIEWS

02 VISUALIZATION

# 01.1 MAP

#### NOTE:



### **VIEW 01 - EXISTING**

#### NOTE:

This document is for discussion purpose only. All figures shown are an approximate estimation and are subject to further design development, accurate site survey and services (drainages, ESB, gas, etc.) and potential existing site restrictions (flooding, trees preservation, traffic, fire etc.). Please note also that any proposed concept layout in this document is subject to full planning permission being granted.



MODEL project: Fortfield Road photography: 09-02-2022 14:06 Canon 5D Mark II 24 mm Lens | location: | viewpoint: View 1 Existing viewpoint: View 1 Existing issued: 09-02-2024

### **VIEW 01 - PROPOSED**

#### NOTE:

This document is for discussion purpose only. All figures shown are an approximate estimation and are subject to further design development, accurate site survey and services (drainages, ESB, gas, etc.) and potential existing site restrictions (flooding, trees preservation, traffic, fire etc.). Please note also that any proposed concept layout in this document is subject to full planning permission being granted.



MODEL WORKS project: Fortfield Road photography: 09-02-2022 14:06 Canon 5D Mark II 24 mm Lens location: E 313250.241 N 229933.280 viewpoint: View 1 Proposed issued: 09-02-2024

5

E&OE

### **VIEW 02 - EXISTING**

#### NOTE:

This document is for discussion purpose only. All figures shown are an approximate estimation and are subject to further design development, accurate site survey and services (drainages, ESB, gas, etc.) and potential existing site restrictions (flooding, trees preservation, traffic, fire etc.). Please note also that any proposed concept layout in this document is subject to full planning permission being granted.



project: Fortfield Road

photography:

09-02-2022 14:24 Canon 5D Mark II

24 mm Lens

location:

E 313402.627 N 229937.518

viewpoint:

View 2 Existing

issued: 09-02-2024

### **VIEW 02 - PROPOSED**

#### NOTE:

This document is for discussion purpose only. All figures shown are an approximate estimation and are subject to further design development, accurate site survey and services (drainages, ESB, gas, etc.) and potential existing site restrictions (flooding, trees preservation, traffic, fire etc.). Please note also that any proposed concept layout in this document is subject to full planning permission being granted.



 MODEL WORKS
 project:
 Fortfield Road
 photography:
 09-02-2022 14:24 Canon 5D Mark II 24 mm Lens
 location:
 viewpoint:
 View 2 Proposed issued:
 Proposed 09-02-2024

### **VIEW 03 - EXISTING**

#### NOTE:

This document is for discussion purpose only. All figures shown are an approximate estimation and are subject to further design development, accurate site survey and services (drainages, ESB, gas, etc.) and potential existing site restrictions (flooding, trees preservation, traffic, fire etc.). Please note also that any proposed concept layout in this document is subject to full planning permission being granted.




 MODEL WORKS
 project:
 Fortfield Road
 photography:
 09-02-2022 09:41 Canon 5D Mark II 24 mm Lens
 location:
 viewpoint:
 View 3 Viewpoint:
 Existing

### **VIEW 03 - PROPOSED**

#### NOTE:


This document is for discussion purpose only. All figures shown are an approximate estimation and are subject to further design development, accurate site survey and services (drainages, ESB, gas, etc.) and potential existing site restrictions (flooding, trees preservation, traffic, fire etc.). Please note also that any proposed concept layout in this document is subject to full planning permission being granted.



MODEL WORKS project: Fortfield Road photography: 09-02-2022 09:41 Canon 5D Mark II 24 mm Lens location: E 313803.328 N 230100.253 viewpoint: View 3 Proposed issued: 09-02-2024


### **VIEW 04 - EXISTING**

#### NOTE:



### **VIEW 04 - PROPOSED**

#### NOTE:



### **VIEW 05 - EXISTING**

#### NOTE:

This document is for discussion purpose only. All figures shown are an approximate estimation and are subject to further design development, accurate site survey and services (drainages, ESB, gas, etc.) and potential existing site restrictions (flooding, trees preservation, traffic, fire etc.). Please note also that any proposed concept layout in this document is subject to full planning permission being granted.



 MODEL WORKS
 project:
 Fortfield Road
 photography:
 09-02-2022 10:23 Canon 5D Mark II 24 mm Lens
 location:
 viewpoint:
 View 5 View 5 Existing

### **VIEW 05 - PROPOSED**

#### NOTE:

This document is for discussion purpose only. All figures shown are an approximate estimation and are subject to further design development, accurate site survey and services (drainages, ESB, gas, etc.) and potential existing site restrictions (flooding, trees preservation, traffic, fire etc.). Please note also that any proposed concept layout in this document is subject to full planning permission being granted.



 MODEL WORKS
 project:
 Fortfield Road
 photography:
 09-02-2022 10:23 Canon 5D Mark II 24 mm Lens
 location:
 viewpoint:
 View 5
 Proposed

### **VIEW 06 - EXISTING**

#### NOTE:

This document is for discussion purpose only. All figures shown are an approximate estimation and are subject to further design development, accurate site survey and services (drainages, ESB, gas, etc.) and potential existing site restrictions (flooding, trees preservation, traffic, fire etc.). Please note also that any proposed concept layout in this document is subject to full planning permission being granted.



 MODEL WORKS
 project:
 Fortfield Road
 photography:
 09-02-2022 10:51 Canon 5D Mark II 24 mm Lens
 location:
 viewpoint:
 View 6 Existing issued:
 E 313812.835 N 229496.769

### **VIEW 06 - PROPOSED**

#### NOTE:

This document is for discussion purpose only. All figures shown are an approximate estimation and are subject to further design development, accurate site survey and services (drainages, ESB, gas, etc.) and potential existing site restrictions (flooding, trees preservation, traffic, fire etc.). Please note also that any proposed concept layout in this document is subject to full planning permission being granted.



MODEL WORKS project: Fortfield Road photography: 09-02-2022 10:51 Canon 5D Mark II 24 mm Lens E 313812.835 N 229496.769 viewpoint: View 6 Proposed issued: 09-02-2024

### **VIEW 07 - EXISTING**

#### NOTE:

This document is for discussion purpose only. All figures shown are an approximate estimation and are subject to further design development, accurate site survey and services (drainages, ESB, gas, etc.) and potential existing site restrictions (flooding, trees preservation, traffic, fire etc.). Please note also that any proposed concept layout in this document is subject to full planning permission being granted.



 MODEL WORKS
 project:
 Fortfield Road
 photography:
 09-02-2022 11:16 Canon 5D Mark II 24 mm Lens
 location:
 viewpoint:
 View 7 View 7 issued:
 Existing

### **VIEW 07 - PROPOSED**

#### NOTE:

This document is for discussion purpose only. All figures shown are an approximate estimation and are subject to further design development, accurate site survey and services (drainages, ESB, gas, etc.) and potential existing site restrictions (flooding, trees preservation, traffic, fire etc.). Please note also that any proposed concept layout in this document is subject to full planning permission being granted.



MODEL WORKS project: Fortfield Road photography: 09-02-2022 11:16 Canon 5D Mark II 24 mm Lens location: E 313571.398 N 229261.549 viewpoint: View 7 Proposed issued: 09-02-2024

### **VIEW 08 - EXISTING**

#### NOTE:

This document is for discussion purpose only. All figures shown are an approximate estimation and are subject to further design development, accurate site survey and services (drainages, ESB, gas, etc.) and potential existing site restrictions (flooding, trees preservation, traffic, fire etc.). Please note also that any proposed concept layout in this document is subject to full planning permission being granted.



 MODEL WORKS
 project:
 Fortfield Road
 photography:
 09-02-2022 11:29 Canon 5D Mark II 24 mm Lens
 location:
 viewpoint:
 View 8 Viewpoint:
 Existing

### **VIEW 08 - PROPOSED**

#### NOTE:

This document is for discussion purpose only. All figures shown are an approximate estimation and are subject to further design development, accurate site survey and services (drainages, ESB, gas, etc.) and potential existing site restrictions (flooding, trees preservation, traffic, fire etc.). Please note also that any proposed concept layout in this document is subject to full planning permission being granted.



MODEL WORKS project: Fortfield Road photography: 09-02-2022 11:29 Canon 5D Mark II 24 mm Lens location: E 313409.196 N 229508.473 viewpoint: View 8 Proposed issued: 09-02-2024

### **VIEW 09 - EXISTING**

#### NOTE:

This document is for discussion purpose only. All figures shown are an approximate estimation and are subject to further design development, accurate site survey and services (drainages, ESB, gas, etc.) and potential existing site restrictions (flooding, trees preservation, traffic, fire etc.). Please note also that any proposed concept layout in this document is subject to full planning permission being granted.



 MODEL WORKS
 project:
 Fortfield Road
 photography:
 09-02-2022 11:52 Canon 5D Mark II 24 mm Lens
 location:
 viewpoint:
 View 9 Existing issued:
 09-02-2024

# **VIEW 09 - PROPOSED**

#### NOTE:

This document is for discussion purpose only. All figures shown are an approximate estimation and are subject to further design development, accurate site survey and services (drainages, ESB, gas, etc.) and potential existing site restrictions (flooding, trees preservation, traffic, fire etc.). Please note also that any proposed concept layout in this document is subject to full planning permission being granted.



 MODEL WORKS
 project:
 Fortfield Road
 photography:
 09-02-2022 11:52 Canon 5D Mark II 24 mm Lens
 location:
 viewpoint:
 View 9 Proposed issued:
 Proposed 09-02-2024

### **VIEW 10 - EXISTING**

#### NOTE:

This document is for discussion purpose only. All figures shown are an approximate estimation and are subject to further design development, accurate site survey and services (drainages, ESB, gas, etc.) and potential existing site restrictions (flooding, trees preservation, traffic, fire etc.). Please note also that any proposed concept layout in this document is subject to full planning permission being granted.



MODEL project: Fortfield Road photography: 09-02-2022 13:41 Canon 5D Mark II 24 mm Lens | location: viewpoint: View 10 Existing | viewpoint: View 10 | View 10 | View 10 | Viewpoint: Viewpoint: View 10 | Viewpoint: Viewpoint: View 10 | Viewpoint: View 10 | Viewpoint: Viewpoint: View 10 | Viewpoint: View 10 | Viewpoint: Viewpoint: Viewpoint: Viewpoint: Viewpoint: View 10 | Viewpoint: Viewpoint

### **VIEW 10 - PROPOSED**

#### NOTE:

This document is for discussion purpose only. All figures shown are an approximate estimation and are subject to further design development, accurate site survey and services (drainages, ESB, gas, etc.) and potential existing site restrictions (flooding, trees preservation, traffic, fire etc.). Please note also that any proposed concept layout in this document is subject to full planning permission being granted.



MODEL project: Fortfield Road photography: 09-02-2022 13:41 Canon 5D Mark II 24 mm Lens | location: viewpoint: View 10 Proposed issued: 09-02-2024

### **VIEW 11 - EXISTING**

#### NOTE:

This document is for discussion purpose only. All figures shown are an approximate estimation and are subject to further design development, accurate site survey and services (drainages, ESB, gas, etc.) and potential existing site restrictions (flooding, trees preservation, traffic, fire etc.). Please note also that any proposed concept layout in this document is subject to full planning permission being granted.



 MODEL WORKS
 project:
 Fortfield Road
 photography:
 15-07-2024 12:25 Canon 5D Mark II 24 mm Lens
 location:
 viewpoint:
 View 11 Existing

 issued:
 16/07/2024

### **VIEW 11 - PROPOSED**

#### NOTE:



MODEL project: Fortfield Road	photography:	15-07-2024 Canon 5D Ma	12:25	location:		viewpoint:	View 11	Proposed
WORKS		24 mm Lens	aik ii	E 313687.500	N 229649.331	issued:	16/07/2024	

### **VIEW 12 - EXISTING**


#### NOTE:



MODEL project: Fortfield Road	photography: 15-07-	2024 11:48 5D Mark II	location:		viewpoint:	View 12	Existing
WORKS	24 mm		E 313361.882	N 229685.036	issued:	16/07/2024	

### **VIEW 12 - PROPOSED**

#### NOTE:



MODEL project: Fortfield Road	photography: 15-07-2024 11:48 Canon 5D Mark II	location:	viewpoint:	View 12 Proposed
WORKS	24 mm Lens	E 313361.882 N 229685.036	issued:	16/07/2024

### **VIEW 13 - EXISTING**

#### NOTE:

This document is for discussion purpose only. All figures shown are an approximate estimation and are subject to further design development, accurate site survey and services (drainages, ESB, gas, etc.) and potential existing site restrictions (flooding, trees preservation, traffic, fire etc.). Please note also that any proposed concept layout in this document is subject to full planning permission being granted.



 MODEL WORKS
 project:
 Fortfield Road
 photography:
 15-07-2024 12:03 Canon 5D Mark II 24 mm Lens
 location:
 viewpoint:
 View 13 Existing

 issued:
 16/07/2024

### **VIEW 13 - PROPOSED**

#### NOTE:

This document is for discussion purpose only. All figures shown are an approximate estimation and are subject to further design development, accurate site survey and services (drainages, ESB, gas, etc.) and potential existing site restrictions (flooding, trees preservation, traffic, fire etc.). Please note also that any proposed concept layout in this document is subject to full planning permission being granted.



 MODEL WORKS
 project:
 Fortfield Road
 photography:
 15-07-2024 12:03 Canon 5D Mark II 24 mm Lens
 location:
 viewpoint:
 View 13 Proposed issued:
 Proposed 16/07/2024

### **VIEW 14**

### NOTE:





### **VIEW 15**

### NOTE:

This document is for discussion purpose only. All figures shown are an approximate estimation and are subject to further design development, accurate site survey and services (drainages, ESB, gas, etc.) and potential existing site restrictions (flooding, trees preservation, traffic, fire etc.). Please note also that any proposed concept layout in this document is subject to full planning permission being granted.





31

## **VIEW 16**

### NOTE:





### **VIEW 17**

### NOTE:





## **VIEW 18**

### NOTE:





**VIEW 19** 







**VIEW 20** 

### NOTE:





**VIEW 21** 

### NOTE:





**VIEW 22** 

### NOTE:





**DUBLIN** 

1 Whitaker Court, Sir John Rogerson's Quay Dublin 2, Ireland +353 1 672 5907 COPENHAGEN

Kirsten Walthers Vej 9, 2500 Valby, Copenhagen +45 3324 5420 LYON

14 Avenue Marc, Sangier, 69100 Lyon +33 9 70 40 71 76

DUBLIN@URBAN-AGENCY.COM WWW.URBAN-AGENCY.COM



#### NOTE: